

Marine Spatial Planning in Bangladesh: A Review

Md. Shahin Hossain Shuva^{1*}, Mohammad Muslem Uddin¹

Department of Oceanography, University of Chittagong, Chittagong.4331, Bangladesh

ABSTRACT

Bangladesh acquired a large maritime area(1,18,813 km2) which is almost the same as its land area; therefore, this vast marine area provoked Bangladesh to use its maritime resources in a sustainable way called this term "Blue Economy". For implementing "Blue Economy" in the marine area a proper ocean management tool is required; unfortunately, Bangladesh is in the early stage of managing its maritime resources. However, Marine Spatial Planning(MSP) is a very popular multidimensional tool for ocean management. Its integrated approach helps to resolve issues between the ocean users and it can secure ecological, economic and social advantages. There are four prerequisites for implementing MSP; among them, Bangladesh satisfies one; therefore other prerequisites should be satisfied as early as possible. The present legal framework is not enough for implementing MSP in Bangladesh though some legal framework is useful therefore, strong legislative protection and framework and integrated policy along with establishing a special authority for MSP are urgent. Stakeholder engagement in policymaking and arranging ocean literacy and regular meeting for them is badly needed to implement MSP in Bangladesh. Short term and long term monitoring can be implemented for monitoring ecosystem components in Bangladesh's maritime area. Marine Spatial Planning and Blue Economy related previous papers(2011-2020) has been reviewed in this study to give perfect guidelines for policy-makers, researchers and concerned individuals to know about the prospects, challenges and mitigation measures of MSP implementation in Bangladesh. This paper will be an important information hub about MSP in Bangladesh.

Keywords: Marine Spatial Planning; Ocean Management; Competent Authority Stakeholders; legislative framework; Ecosystem Monitoring Blue Economy; Bangladesh

INTRODUCTION

Bangladesh is a coastal country with a huge population (approx. 18 crores) density according to its land area and it consists of a 710 km coastline where 35 million people are lived in the coastal area, and 1 million people are dependent on the fisheries sector for their livelihood. However, due to the scarcity of proper knowledge about the sustainable use of ocean resources, the marine ecosystem is in danger. In recent years, the use of the ocean has increased, putting enormous anthropogenic pressure on the ecology [1] that is alarming. The maritime settlements have given Bangladesh entitlement on 118,813 km2 in the Bay of Bengal comprising her territorial sea where the shallow shelf sea and continental shelf account for roughly 20% and 35% of the

total, with the remaining (45%) situated in deeper waters [2] but Bangladesh, as a coastal country, is still in the early stages of managing its maritime resources[3] though these vast maritime area influences for thinking about "Blue Economy" which is better stewardship of blue resources. Withal, the depletion of living resources [4], marine pollution [5], and dangers to the marine ecology [3] will all be difficulties for Bangladesh as a result of the implementation of these blue economy activities. The blue economy itself has many challenges [6] and Bangladesh's current ocean resource management trends are insufficient to meet these concerns [7]. So, it is mandatory to have a better ocean management tool for Bangladesh that can be used for better utilization and benefit from the maritime area without harming the marine environment. Ecosystem-Based

*Correspondence to: Md. Shahin Hossain Shuva, Department of Oceanography, University of Chittagong, Chittagong.4331, Bangladesh, Tel: 8801303262821; E-mail: shuvocuocean@gmail.com

Received Date: August 13, 2021; Accepted Date: November 12, 2021; Published Date: November 22, 2021

Citation: Shuva SH, Uddin MM (2021) Marine spatial planning in Bangladesh: A Review. J Coast Zone Manag 24:p026.

Copyright: © 2021 Shuva SH, et al. This is an open-access article distributed under the terms of the Creative Commons Attribution License, which permits unrestricted use, distribution, and reproduction in any medium, provided the original author and source are credited.

Management (EBM) is a critical tool for managing development activities in coastal and marine areas [8]; which emphasizes the importance of maintaining or improving marine ecological structure and function, as well as the societal advantages that healthy seas deliver [9]. There are many ways to conduct ecosystem-based management (EBM); some of them are Integrated Coastal Zone Management (ICZM), Marine Spatial Planning (MSP), Marine Protected Areas (MPA), and activities supporting carbon sequestration approach [10].Among them MSP has evolved into a critical appliance for identifying and utilizing marine areas, as well as developing plans for long-term ocean governance [4].

UNESCO-IOC defines that "Marine spatial planning (MSP) is a public process of analysing and allocating the spatial and temporal distribution of human activities in marine areas to achieve ecological, economic, and social objectives that are usually specified through a political process"[11]. According to [12], MSP is a tool to improve decision-making and give an ecosystem-based approach to regulating human activities in the marine environment. MSP implementation will help to strengthen planning and management systems for safeguarding the health and services of marine ecosystems, with a focus on striking a balance between economic development and environmental conservation [13]. Besides, MSP is a useful appliance for multidimensional use management since it brings together different sectors to define goals and implement plans [14] and it has evolved into a management tool for resolving issues between ocean users [15] and it can impact the location, timing, and method of human interventions[16]. Moreover, MSP may connect sectors to sectors, people to places, and development to biodiversity, according to evaluations of existing MSP examples around the world [17].MSP is a critical tool for establishing a holistic, long-term, and sustainable framework for social, territorial, and economic development[18] and it is a dynamic process that may adapt to changing environmental and policy conditions in the maritime environment[19]. MSP is based on Integrated management, which recognizes the complete range of interactions within an ecosystem, including human uses, rather than focusing on particular concerns, species, or ecosystem services [20]. Furthermore, MSP's finest characteristic is its integrated approach, which allows planners to take into account varied ocean users as well as environmental implications on ocean regions [21], and it has been implemented in 20 nations so far, and by 2030, at least one-third of the world's EEZ will have government-approved MSP [22].

Ocean governance willingness is at the apex by the government of Bangladesh that is proved by the statement of Prime Minister Sheikh Hasina that is "Bluewater is a heritage for our people; we are committed to conserving and protecting our Bay, as a timehonoured responsibility" [3]. For managing the maritime area, MSP is a crucial tool [23] and for Bangladesh, it is also true[1]. Bangladesh may adopt MSP as a tool to manage its resources and achieve long-term blue growth [24]. The creation, correct design, and implementation of Marine Spatial Planning (MSP) are critical for Bangladesh to manage and utilise blue economy resources through a place-based integrated plan among diverse entities of a coastal state for long-term usage and development [5]. MSP was originally intended to be used by the Bangladesh government to create Marine Protected Areas (MPAs), but it is currently being considered as a tool to administer MPAs and Emission Control Areas(ECAs)[25]. The time has come to develop an efficient MSP policy and strategy at the national level, with the help of an authorized body under the PM's office for sector-by-sector development of the Bay of Bengal's blue economy [24]. Bangladesh's 7th five-year plan [25] expressed a desire to implement MSP in its maritime domain, which includes the exclusive economic zone, territorial water, and continental shelf [26] and in the 8th five-year plan Bangladesh also emphasizes Blue Economy development [2]. The present legal framework for marine environmental conservation in Bangladesh has many flaws and does not embrace the ecosystem approach or MSP [27]. Defining stakeholders and their conflicts, their engagement in the process, and identifying an authority for their early engagement in the process are just a few of the problems that come with starting the MSP process [24]. [28] Stated that for a developing nation like Bangladesh, MSP is a new idea, thus only a few individuals are aware of it. Some research has been done previously about MSP implementation in Bangladesh but the information is scattered therefore this review paper gathered all information in a place. However, this research will be an important information hub for policymakers, researchers and concerned individuals to know about the prospects, challenges and mitigation measures of Marine Spatial Planning (MSP) implementation in Bangladesh. The main objective of this paper is to give a lucid idea of overall MSP as well as its function in Bangladesh to date.

MATERIALS AND METHODS

Previous papers on Marine Spatial Planning and Blue Economy during 2011-2020 has been reviewed to carry out this study. These papers are collected from Google Scholar, ResearchGate, Science Direct and Keyword-based web search. These all papers are qualitative research work based on the primary and secondary data and this research only used the secondary data from the literature review.

CHARACTERISTICS AND BENEFITS OF MSP

MSP is a science-based, future-oriented technique that demands a thorough understanding of physical, biogeochemical, and ecological patterns and processes in the ocean, as well as human interactions and it has recently gained traction as a novel method to long-term marine resource management that integrates economic, environmental, and social concerns into a single management platform [18]. To conserve natural ecosystems and breeding grounds, MSP puts limits based not just on space but also on time [4]. The development of MSP might help fulfil the goals of safeguarding the maritime environment, regulating and mitigating environmental pollution, and conserving biodiversity [27]. Terrestrial Spatial Planning (TSP) is MSP's land based cousin [29]. The characteristics of MSP is given in (Fig. 01).




Figure 01: MSP Characteristics (Information source [30].

The purpose of MSP is to secure ecological, economic and social advantages through Ecosystem-based management [31]. According to a review of current MSP examples, distinct gains in the economic, ecological, and administrative sectors have been recognized a few years following MSP implementation [32]. (Fig. 02) shows the MSP benefits which depict that MSP is the best approach for ocean resource management.

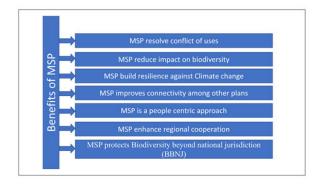


Figure 02: MSP Benefits (Information source [18] and [33].

APPROACH TO MSP

Pre-planning, planning and implementation are the three planning phases in most MSPs [18]. Several attempts have been made to define methodological standards for MSP [18], and the most prominent guideline, 'Marine Spatial Planning: A Step-by-Step Approach to Ecosystem-based Management' was released by the Intergovernmental Oceanographic Commission of UNESCO [34]. IOC (UNESCO) provides a methodological framework for the MSP process, which includes ten steps that can be applied to any geographic environment [18]. Besides, there are many other EU pilot projects, such as Balt Sea Plan, Plan Coast, and Shape, which also give a methodology for building MSP in various scenarios [35]. The ten steps (Fig. 03) is a perfect prescription for implementing MSP. According to [5], It is necessary to have current knowledge on diverse maritime phenomena, marine resources, their utilization and users, managers and agencies, their interactions and responses to varied consumption patterns, seasonality and rough forecasts of future usage of these resources, potential users, and projected changes in management practices, besides It may also require some historical data, such as which resources were extinct and

under what conditions, and so on aside from a group of professionals who can create and execute the MSP framework and analytics to adopt MSP.



Figure 03: Ten Steps to Adopt Marine Spatial Planning (Information source [5].

Different governmental organizations, NGOs, universities, and research institutions may collect the essential data and information, which is also shared across scientific publications. Much of this information may already be available; however, some may need to be created, and others may never be economically or technically possible to examine [5].

POTENTIALS OF MSP IN BANGLADESH

Bangladesh is one of the world's fastest developing countries and over the last ten years, the country's GDP has increased by more than 7%[36]. The coastal zone of Bangladesh covers 710 kilometres of shoreline and 47,201(km2) of land, accounting for 32% of the country's total landmass. Bangladesh's coastal estuaries and marine areas are home to a diverse range of flora and fauna and the coastline contains unique biological features such as the world's longest sea beach and the world's largest single block mangrove forest, Sundarban[18]. According to [26] Bangladesh's shoreline is part of the vast Bay of Bengal marine ecosystem, which is rich in species; additionally, artisanal and commercial fishing, shipping, oil and gas exploration, submarine cable, shipbreaking, and tourism are all the scope of blue economic development. As Bangladesh is a coastal developing country, its maritime area is engaged with fishing, shipping, oil and gas exploration, shipbuilding, ship recycling, salt production, and many more [28].

Bangladesh has been motivated to explore its ocean resources as a result of two legal settlements delimiting the country's maritime boundaries in the Bay of Bengal [27]. Bangladesh aims to utilize most of its ocean area to sustain its rapid economic expansion [33]. Bangladesh, being a maritime country, is attempting to plan the use of its coastal and marine areas to accomplish blue economy goals that will assist the United Nations (UN) to achieve its sustainable development goals [37]. Bangladesh's future seascape will be shaped by a resourceful maritime space, a desire to boost the blue economy, and worldwide commitment to achieve SDG14 and Overexploitation, pollution, invasive species, and other environmental consequences of maritime activity must be addressed[18].

For a successful blue economy development in Bangladesh, MSP is a good option as a management tool of blue resources in the Bangladesh EEZ (Fig. 04). In addition to the traditional sectors, new sectors are emerging in the ocean areas, each with its own set of goals and objectives where MSP may be able to assist various industries in achieving their goals in a long-term manner [33]. Bangladesh is attempting to implement MSP in its maritime territory after all prior efforts failure, including ICZM and ICOM [24]. While the MSP has yet to be completed, the Bangladeshi government recently released a background document titled "Strategy for Ocean and River Resource Management" for the seventh five-year plan (2016-2020) to promote inclusive development and progress in the maritime areas [38]. Bangladesh should manage it all maritime resources under a well-structured MSP, if Bangladesh fails to do that, it cannot achieve SDG, proper utilization of blue resource, and the coastal and marine environmental protection [3]. Fig.05 shows the busy seascape of Bangladesh.

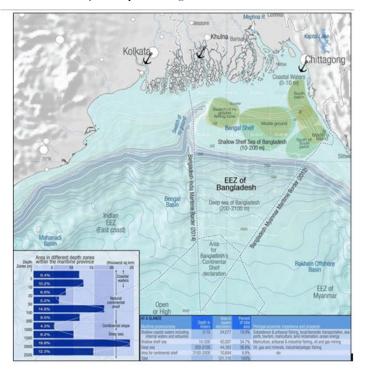


Figure 04: EEZ of Bangladesh [39].

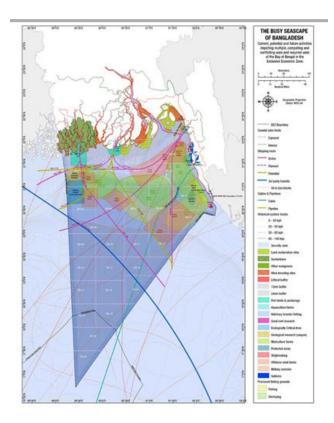


Figure 05: The Busy Seascape of Bangladesh [24].

MSP IMPLEMENTATION PREREQUISITES AND BANGLADESH

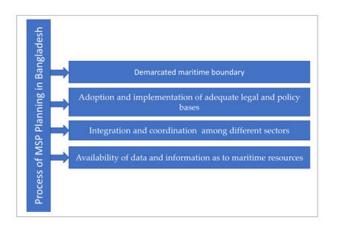


Figure 06: Marine Spatial Planning (MSP) Prerequisites (Information Source [5])

For the first prerequisite, Bangladesh already satisfied the condition by the two recent maritime settlements from Myanmar (2012) and India (2014). In Bangladesh, there are some plans and laws, although they are dispersed and vary by sector or department; and there is no comprehensive strategy or regulation for MSP in the Bay of Bengal [5]. Bangladesh urgently needs an integrated policy and legal framework [3]. Therefore, the second prerequisites are yet to satisfy. Bangladesh has yet to identify the departments responsible for bringing MSP under one umbrella as the concepts of blue economy and marine spatial planning are relatively new; so the third prerequisite is yet to satisfy [5]. Final prerequisites is a must to satisfy as

Bangladesh has scant knowledge about the Bay of Bengal's resources [5]. These four prerequisites must have to satisfy by Bangladesh as early as possible for a perfect MSP and to take the fruits from the blue economy.

LEGAL REGIME FOR MSP IN BANGLADESH

The Territorial Waters and Maritime Zones Act 1974; the Territorial Waters and Maritime Zones Rules 1977; the Environment Conservation Act 1995; the Environment Conservation Rules 1997; and the Biodiversity Act 2017 are all significant legislation concerning the conservation of the maritime environment in Bangladesh. In Bangladesh, the existing legislative framework for marine conservation does not mandate MSP and the existing legislative framework lacks appropriate and coordinated institutional provisions for MSP development; however, numerous rules in present legal systems are crucial to the development of MSP [27].

The Maritime Zones Act requires authorization to explore any ocean resources inside Bangladesh's economic zone and continental shelf where the Maritime Zones Rules specify the specific requirements that must be met for the authorization to be granted; and If the competent authority is convinced that the allowed operations will not pose a harm to marine life resources, authorization is given [27]. This Act mandates the implementation of conservation measures in the zones to safeguard the sea's living resources from indiscriminate exploitation, depletion, or annihilation where Reservation Zones (areas) in the Economic Zone are defined under the Maritime Zones Rules [27]. Zoning is a toolbox for putting the ecosystem concept into practice to achieve a healthy marine environment by separating possibly competing ocean uses [34]; in other words, zoning is a technique for implementing MSP in specified maritime areas [40]. The principal goal of the Environment Act and the Environment Rules is to reduce and regulate pollution in the environment but there are no specific rules for marine conservation in these Act; nevertheless, the laws for environmental conservation can be expanded to include the conservation of the marine environment and the development of MSP [27]. The MSP process' regulatory structures successfully manage polluting activities and risks to marine biodiversity [22]. In Portugal, Poland, and Australia, the Department of Environment and Energy is in charge of MSP implementation [41]; so in Bangladesh, the Department of Environment can be the driving force behind the growth of MSP [27]. There are no provisions in the Biodiversity Act that are specifically related to marine biodiversity conservation; however, it contains several regulations that are pertinent to the protection of marine biodiversity and the development of MSP in Bangladesh [27]. Although the existing institutional structure does not focus on marine biodiversity, these arrangements can be changed to be accountable for marine biodiversity protection. Moreover, the existing legislative framework for marine environmental protection in Bangladesh has several flaws and does not integrate the ecosystem approach or MSP. Bangladesh should modify its current legal framework to include suitable

measures for marine protection. The development of MSP in Bangladesh should be delegated to a lead agency [27].

DIFFERENT ENTITIES OF MSP PROCESS IN BANGLADESH

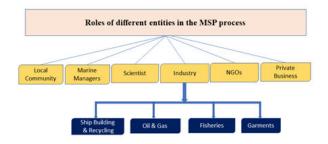


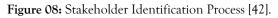
Figure 07: Different Entities in MSP Process (Information Source [42]).

(Fig. 07) shows the most important entities in the MSP process and for a perfect MSP implementation in the Bay of Bengal.

STAKEHOLDER ENGAGEMENT IN MSP IN BANGLADESH

Individuals, people, or organizations who are interested in, participating with, or influenced (positively or adversely) by a specific initiative or activity related to resource usage in some manner are the stakeholders [12]. The MSP process cannot begin without the involvement of stakeholders [31] (Fig. 06). Stakeholder engagement can help to improve the outcomes of maritime spatial planning by allowing for more genuine, wellinformed decisions and boosting the effectiveness of management measures [12, 43-47]. MSP has not been designed and executed in Bangladesh in collaboration with diverse stakeholders [48]. The government must identify all stakeholders and conduct a workshop or seminar for them so that they may engage [37] and the government should make an effort to engage these non-public stakeholders in policymaking [26]. Bangladesh needs to understand the potential industries in the blue economy to find stakeholders [28]. According to the MPEMR press release, In 2017, Bangladesh's Ministry of Foreign Affairs recognized 26 blue economy-related industries [33]. Nobody has taken any steps to identify the stakeholders in specific industries after that endeavour. As a result, identifying the parties, their interests, and conflicts in the marine area is a time-sensitive requirement [1]. There is no active body in place to bring all of these parties together [33]. According to [18] it is necessary to engage with stakeholders before making decisions and to update stakeholders when each phase is completed and a legally enforceable, statutory MSP project based on scientific understanding and collaboration with stakeholders can open up a new horizon for Bangladesh's marine landscape. To begin the MSP process in any region, UNESCO advised that stakeholders and conflicts be identified, as well as a responsible authority to manage the MSP [22]. (Fig. 08) shows the stakeholder identification process.

Stakeholder Analysis Influence Matrix Matrix Self sasensment survey



Nobody knows who will do the stakeholder analysis or who the main stakeholders in a particular industry are and miscommunication among stakeholders, disjointed governance, biased decisions, a lack of trust, and misunderstandings about other stakeholders are some of the problems that stakeholders face when participating in the MSP process [24]. Stakeholder analysis is a crucial step to perform early in the MSP process to involve stakeholders [12]. The stakeholder analysis will provide the government with a comprehensive picture of the various stakeholders in the MSP process. Therefore, three groups of stakeholders have been formulated [33] for better understanding (Fig. 09).

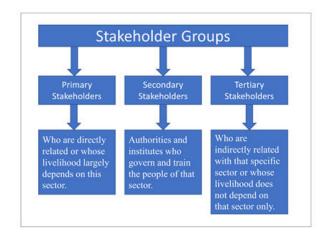


Figure 09: Stakeholders Group of Each Sector [33].

Based on the interview (Fig. 10) data existing stakeholders in different sectors(Table 02) has been identified and by using that information stakeholder analysis(Table 03) and existing stakeholder statistics(Fig. 11) has been reported by [33].

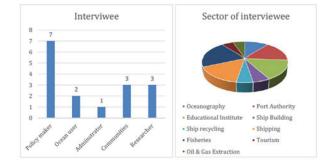


Figure 10: Details of Interviewee [33].

Identifying Stakeholder

 Table 01: According to Blue Economy Cell(BEC) Stakeholders

 identification[42].

Inshore Stakeholder	Offshore Stakeholder			
Chittagong Port Authority, Mongla Port Authority, Payra Port Authority.				
Owners of the ship breaking yard of Bangladesh.	Owners of Inland Ship			
Owners of Shipbuilding, ship repair yards and dry docks of Bangladesh	Owners of fishing vessel			
The local authority of 19 District and 48 Upzilla (Sub-district)	Artisanal fisheries community			
Forest Department for managing mangrove forest	Sand Extraction(small scale)			
Aquaculture firms owners	Dredging and sand extraction(Large Scale)			
Buyers of fish at fish landing station	Mercantile marine office			
Coastal communities about 34.8 million people	Recreational boating, diving and activities			
Hotels and business centers in costal tourism	Ships engaged in costal tourism			
Marine related business	Oil and gas exploration company			
Fish processing and fisheries related business	Supply vessel for Oil and Gas exploration			
Salt Production farmers and businessman	Wind Firms company			
Educational Institute	Environment Department			
NGOs and Consultant groups	Military and defense activities			
Fisheries department	Deep Sea port			

LPG and LNG Terminal	Single mooring Buoy Terminal

Table 02:Existing Stakeholders in Different Sectors ofBangladesh[33].

Sector	Primary	Secondary	Tertiary
Fishing	Artisanal fisherman, Industrial fisherman, Recreational fisherman, Fishing vessel Owner, Fish traders, Cold Storage Owner.	MOF, DOF, Marine fisheries academy, IMSF, BORI	-
Merchant Shipping	manning agents, Ship	MOS, DOS, BOMMA, BMA, BSMMRU, Private marine academy, NMA	BGMEA, Exporters and Importers.
Shipbuilding	Ship owner, Worker, Ship recycling industries	MOI,MOS,DO S	Plumbers, Electricians.
Seaports		MOS, Port authority, DOS, BGMEA	Seafarer
Ship recycling industries	Shipyard owner, Worker, Ship building industries	MOI,MOS,DO S,DOE	Ship building industries, NGOs
Costal aquaculture and marine culture.		MOF,DOF,IMS F,BORI	Fish consumers, Superstore Owners, C&F agents, port authorities, Shipbuilders.
Oil and gas	Consumers , Industries, Gas exploration industries, Gas exploration workers, engineers	Petro Bangla, MOI, MOE	Ports, shipbuilders, LNG sellers.

Salt production	Sea producers, Salt traders	MOA,BARI,BA DC,	Salt consumers superstore Owners.	
Costal tourism	Owner of hotels, Motels travel agents, Tour guides, Passenger ferries.	MOT,DOT	MOE, DOE.	
Marine surveillance	Coast guard, Port authorities.	MOS,DOS	Shipbuilders, Seafarer.	
Human Resource Development	BMA, NMI, BEPTC, BSMMRU, BORI, IMSF	MOS,DOS	Seafarer, Maritime Professionals.	

Table 03: Stakeholder Analysis[33].

Stakeholders Ministri Authori Depart Corpor Industri Institut Comm ties ment ation & es unities es es Cells Banglad fish Ministry Depart Banglad Artisana of ment of esh patty, esh 1 fisheries fisheries fisheries fisheries fisherm fish develop & research an, processi livestock institute industri ment ng corporat industry al ion Banglad fisherm aquacult esh an, ure marine fishing industry fisheries vessel academy owner, fishing gear supplier s, cold storage owner, fish exporter & importe r Ministry Chittag Dept of Banglad ship Banglad sea builders of shippinz esh esh fearer, ong shippin port shippinz , marine ship corporat Chittag authorit academy owners, g y, Payra ong dry ship ion , dock national agents, port authorit maritim stevedor e es, ship y, Mongla training repair institute port deck authorit & у engine

OPEN OACCESS Freely available online

OPEN ORCESS Freely available online

Ministry of Industry				ship recyclin g industry	personal training center	shipyard owner	Ministry of Agricult ure			Banglad esh agricult ure develop ment corporat ion	sea salt produci ng industry	Banglad esh agricult ural research institute	Sea salt procedu re
Ministry of power, energy and mineral resource s	Sustaina ble and renewab le energy develop ment authorit y	of	Banglad esh petroleu m corporat ion, Petro Bangla, blue econom y cell	gas explorat ion compan ies, sand extracti on compan		Oil & gas explorat ion Enginee rs, sand extracto r	Ministry of local govern ment & rural develop ment co- operativ e	esh rural					
Ministry of civil aviation		Banglad esh tourism	Banglad esh tourism		national hotel& tourism	motel owners,	Ministry of foreign affairs	Maritim e affairs unit					
and tourism		board	corporat		training institute	travel agencies , tour guides, owner of passeng er ferries	Ministry of home affairs			Chittag ong city corporat ion, Khulna city corporat ion			
ministry of Environ ment & forest		Banglad esh climate change trust & dept. of forest			Banglad esh forest research institute	Environ mental NGOs	Ministry of water resource	esh				Banglad esh river research institute	
Ministry of plannin g	Implem entation , monitor ing & evaluati on division	esh plannin g commis				ocean planner s	Ministry of science & technol ogy					Banglad esh institute of technol ogy, Banglad esh oceanog raphic	
Ministry of educatio n		depart of seconda ry & higher educatio n			Bangaba ndhu Sheikh Muzibur Rahma n Maritim e Universi ty	hers, universi	Ministry of digester manage ment Ministry	Land	Depart ment of digester manage ment			research institute	
							of land	reforma tion board					

PM Office	Banglad esh econom ic zones authorit y		Sustaina ble develop ment goal cell		
17 ministri es	12 authorit ies	11 departm ent	8 corporat ion & 2 cells	12 institute s	22 commu nities

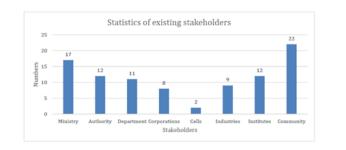


Figure 11: Statistics of Existing Stakeholders of Bangladesh [33].

It is clear from the stakeholder analysis (Table 03) that there are a lot of stakeholders that must work together to begin the MSP process. According to MOFA(2018), it is Regrettable that there is no competent authority that can bring all of these parties together[33].

Identifying the Competent Authority for Coordinating the MSP in Bangladesh

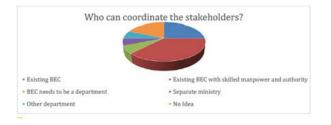


Figure 12: Competent Authority for Coordinating Stakeholder [33].

[33] Stated that the current Blue Economy Cell (BEC), with its competent workforce and authority, is capable of coordinating all stakeholders and engaging them early in the MSP process (Fig. 12).

Way of engaging stakeholders early in the MSP process

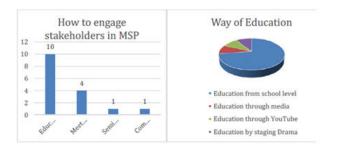


Figure13: Way of Engaging Stakeholders Early in the MSP Process [33].

Education, Ocean Awareness, Dialogues, and Meetings can assist in including stakeholders early on in the process (Fig. 13)

Identify current disputes and methods for resolving them among stakeholders

In the marine sector of Bangladesh, there are two forms of conflict: user-user conflict and user-environment conflict. As a result, to settle all of these issues, the government is attempting to include all stakeholders in the decision-making process [24]. (Table 04) shows the existing major conflicts among stakeholders in Bangladesh which were identified by an interview conducted by [33].

Table 04: Existing Major Conflicts Among Stakeholders [33].

							_			
Exis ting maj or conf licts amo ng stak ehol der.										
Stak ehol ders	Ind ustri al Fish eries	Arti sana l fish eries	ship ping	port	ship recy clin g	oil & gas extr acti on	salt proc edur e	sand extr acti on	tour ism	Nat ure & Bio dive rsity cons erva tion
Ind ustri al Fish eries		Yes	Yes	No	Yes	Yes	Yes	Yes	Yes	Yes
Arti sana	Yes		Yes	Yes	Yes	Yes	Yes	Yes	No	Yes

l Fish eries										
Ship ping	Yes	Yes		No	No	Yes	yes	Yes	No	No
Port	No	Yes	No		No	No	No	Yes	Yes	No
Ship recy cling	Yes	Yes	No	No		No	No	No	Yes	Yes
Oil & gas extr actio n	Yes	Yes	Yes	No	No		No	Yes	No	Yes
Salt proc edur e	Yes	Yes	Yes	No	No	No		No	No	No
San d extr actio n	Yes	Yes	Yes	Yes	No	Yes	No		No	Yes
Tour ism	yes	yes	no	yes	no	no	no	yes		no
Nat ure & Biod ivers ity cons erva tion	yes	yes	no	no	yes	yes	no	yes	no	

Approaches for settling stakeholder conflicts

Most respondents (Fig. 10) believed that regular meetings among stakeholders are the greatest way to decrease disputes, integrate stakeholders, and close the information gap between them because meetings allow stakeholders to voice their perspectives and goals for ocean usage. As a result, they may be able to find a solution to a competing issue[33]. Existing Major Conflicts Among Stakeholder are showed in (Fig. 14).

OPEN O ACCESS Freely available online

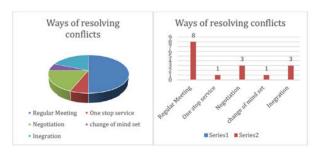


Figure 14: Ways of Resolving Conflicts Among Stakeholders [33]

Because fishing and shipping are the two most important sectors in Bangladesh's marine area, the government must first recognize the problems and conflicts that these two industries face[1]. According to research studies, ocean zoning and the place-based management strategy can decrease stakeholder disputes[49]. However, NGO's, researchers, scientists, local leaders, ethnic groups, labour organizations, sports clubs, and religious groups all have a role to play in the MSP process and they should be consulted early on in the MSP process by the government[38]. Understanding the good outcomes of the MSP process might inspire civil society to participate more actively in the MSP process[50].

DATA MANAGEMENT FOR MSP PROCESS

Available Data in Bangladesh

The Ministry of Foreign Affairs' "Blue Economy Cell" (BEC) provides information on maritime areas and stakeholder involvement and the Institute of Marine Science and Fisheries (IMSF) is gathering and archiving all accessible data in preparation for future usage through geospatial data on various stakeholders and maritime areas is scarce in Bangladesh[42]. Additionally, Fisheries, shipping, maritime environment protection, conservation, and the oil and gas sector are among the top sectors that save and retain their data [3]. (Fig. 15) shows the MSP data management framework.

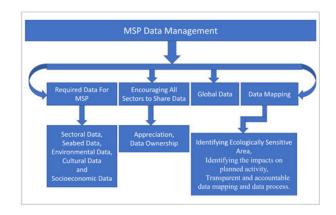


Figure 15: MSP Data Management Framework (Information Source [42].

OPEN O ACCESS Freely available online

MONITORING

Different aspects of the environment, such as biodiversity, ocean health, and marine management performance, should be considered by the government during monitoring. However, different tools for monitoring ecosystem components(Table. 05) and besides this, short term and long-term monitoring can be implemented[42].

Table	05:	Different	Tools	for	Monitoring	Ecosystem
Compo	onents	[51].				

Platform (section in manuscript)	Sensor availability	Current issue	Future uses	Limitations
Research vessels(Rese arch vessels)	Acoustics, sample collection, CTD, camera/ light imaging, hydrophone , passive sampler, visual taxonomy	Virtually all monitoring	Continued use for sampling and monitoring. Likely to be used as platform to launch autonomous vehicle and service fixed point observation system.	Expense, availability
Fixed point marine observation system(Fixed point marine observation system)	Some sample collection, CTD, light/ camera imaging, hydrophone , passive sampler	Wave height	Increased network, potential for increased sample collection (water), mounting of biosensors, mounting of plankton microscopy.	Expense of servicing, limited for locations (not in shipping channels)
Other vessel(Volun tary observation Ships and ships of opportunity	Variable availability: acoustics, sample collection CTD, camera/ light imaging hydrophone , ferry box	Fisheries research; sea-bed mapping; Ferry Box	Continued used alongside citizen science for monitoring; Ferry Box.	good-will, limited to certain sea
Mobile platform(su bsurface Floats, Remotely operated and	Acoustics, CTD, camera/ light imaging, water sample	Argo float fleet; sea- bed map[ping	Large potential for oceanograp hic measureme nts acoustic and	Power usage 9battery life; must be launched and recovered

Autonomou s Vehicles	collection(li mited)		potential for some sampling.	
Unmanned aerial vehicle(Rem otely-Piloted Aircraft)	Camera, GPS	commercial shoreline surveys, not yet used for environmen t monitoring	Increased range to target greater areas, longer battery power, greater degree of automation, launch from RV	Battery power, lega limits to flight patterns (up to 1 KN from pilot)
Citizen Science(Citi zen Science)	Species ID. e DNA sample collection, litter sample collection, catch diaries	Non- indigenous	Large potential to record data and collect samples for Shore based and shallow water studies.	reliability,
Satellite(Sat ellite)	Camera/ light imaging, data transfer from automated platforms	Water quality(algal bloom)	Increased sensor types, increased resolution and increased coverage	Initia expense, cloud cover reduces capability, only surface measureme nts
CTD(sensor)	Salinity	vessel, animal tag,	As current, perhaps with further miniaturizat ion	Limitec variables
Acoustics(A coustics)	Depth measureme nts, sea bed mapping	RV, mobile or static autonomous platform	As current	Large data storage required, often requires specialist vessel
Camera/ light imaging(Ca meras)	Eutrophicati on, biodiversity fish stock assessment	RV, citizen science, mobile or static autonomous platform, satellite, UAV	Continued developmen t of resolution and non- visible light	Images may require expert analysis, large data storage required, power use on remote platform

HF Radar [High- Frequency Radar]	Wave height	Onshore Or Offshore Static Platform	As current	Initial expense and upkeep, limited function
Visual taxonomy (high- frequency radar visual taxonomy- Benthic macro fauna, and visual taxonomy- plankton	Fish stock assessment, biodiversity, no- indigenous species	Sample Collection; : RV, citizen science. Analysis: RV or laboratory	Reduced capacity due to reducing expertise	
Biosensor (Biosensors)	none with in ecosystem monitoring			
Molecular biology techniques (Molecular Biology Techniques)		Sample collection: RV, citizen science, mobile or static autonomous platform, Analysis: RV or laboratory	in deployable form, uses	expertise,
Passive sampler (Passive sampler)	Chemical monitoring	Sample collection: RV, Ferry Box, static (autonomou s) platform, Analysis: laboratory	equipment and	Not universally accepted as suitable for analysis of biota
Analytical chemistry	Chemical monitoring, water quality	Sample collection: RV, citizen science, mobile or static autonomous vehicle, Analysis: RV or laboratory	Continued developmen t of equipment and methods	Expensive equipment
Biological effects	Chemical monitoring, Eutrophicati on	Sample collection: RV	As current	Expensive and laborious sampling

		Analysis: RV or laboratory	
Hydrophon e	Underwater noise	Usually static platform, animal tag, RV	sensitivity, miniaturizat

MSP FRAMEWORK FOR BANGLADESH

Table06:PossibleMSPFrameworkDevelopmentinBangladesh[18].

	TASKS	ACTORS	
Defining vision and goal for marine		Ministries and state authorities	
project	The relationship	National stakeholders	
	between planning goals	Experts	
	and the principles		
management	Defining the authority for MSP	Ministries, state authorities	
effectiveness of MSP PROJECT	Understanding	National stakeholders	
	legislative context	Experts	
	Evolution of institutional components		
Analyzing existing	Assessment of	Scientific institutes	
marin context	ecosystem, ecosystem services	NGO and socia worker	
	Assessment of socio- economic conditions, activities	Professional Experts	
	Assessment of socio- culture context		
,	000	Local government	
marin context	stakeholders	NGO and socia	
	Setting specific objectives		
	Defining current and possible future condition	Professional Experts	
Developing plan,	Identify key issues	Universities, Institutes	
scenario	Developing		
	alternative scenario	Stakeholders	
	Developing draft plan	Professional Experts	
D ()	Developing and	Local government	
Defining			
Defining management plans elaborating What, by	evaluating management actions	NGOs, Social worker	

Shuva SH, et al.

Defir actor	ning	potential	
	ning ime fra	indicator me	

For the effective implementation of MSP in Bangladesh, it is preferable to utilise current systems rather than establishing new management authorities(Table 06) [18]. However, MSP is a continual process that should be assessed regularly depending on its results. MSP is assessed every 5 years in most situations throughout the world to review the target outcome in a variety of methods and kinds to incorporate stakeholder aspects in the planning process. Additionally, Municipal administration involves comprehensive planning, development, and execution duties at the local or municipal level(Fig. 16)[18].

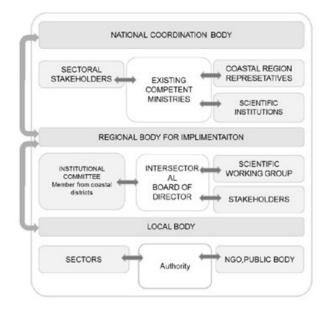


Figure 16: Prospective Implementation Framework for MSP in Bangladesh [18].

CHALLENGES FOR MSP IMPLEMENTATION IN BANGLADESH

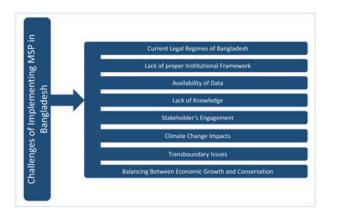


Figure 17: Challenges of Implementing MSP in Bangladesh (Information source [33, 52]).

The challenges (Fig. 17) should be overcome for a perfect MSP implementation in Bangladesh which will help to achieve the blue economy goal of Bangladesh.

RECOMMENDATIONS

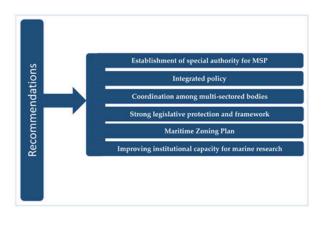


Figure 18: Recommendations for Implementing MSP in Bangladesh (Information source [5,52])

Recommendations (Fig. 18) can be taken to manage Bangladesh's maritime boundary excellently. More research on this sector is needed for a better understanding of the MSP.

CONCLUSION

Bangladesh attained a large maritime boundary from two neighbouring countries recently and that motivates Bangladesh Government to think about the blue economy but to fulfil this blue economy desire a proper ocean management tool is required and Bangladesh is in the early stage of managing its maritime resources. MSP is the best way to ecosystem-based model implantation in the marine spaces. Further, it is a multidimensional use management tool for marine areas which helps to resolve issues between the ocean users and an integrated approach is the best characteristic of it and the objectives of it are to secure ecological, economic and social advantages. Bangladesh satisfied one prerequisite among four to implement MSP in its marine space. Though some present legal framework is crucial for the MSP implementation, it is not enough for implementing MSP in Bangladesh maritime area; therefore, strong legislative protection and framework and integrated policy along with establishing a special authority for MSP is urgent in Bangladesh. Bangladesh government need to identify stakeholders, engage them in policymaking through the seminar, workshop and campaign. Additionally, regular meetings among stakeholders, ocean zoning and place-based management strategy can decrease stakeholders disputes in marine space. For monitoring ecosystem components some tools and short term and long term, monitoring can be implemented. Past studies (2011-2020) on Marine Spatial Planning and Blue Economy has been reviewed and a lucid idea on MSP as well as its function to date in Bangladesh maritime area are given in this study; which will be a crucial guideline for policy-makers, researchers and concerned individuals to know about the prospects, challenges and mitigation measures of MSP implementation Bangladesh.

OPEN ACCESS Freely available online

REFERENCES

- Shamsuzzaman MM, Islam MM. Analysing the legal framework of marine living resources management in Bangladesh: towards achieving Sustainable Development Goal 14. Mar Policy. 2018;87:255–62.
- 2. General Economics Division. 8th Five Year Plan: Promoting Prosperity and Fostering Inclusiveness. 2021.
- Hussain MG, Failler P, Karim A Al, Alam MK. Major opportunities of blue economy development in Bangladesh. J Indian Ocean Reg. 2018;14(1):88–99.
- 4. Hassan D, Haque E. Marine spatial planning in the Bay of Bengal sub-region in South Asia. Transbound Mar Spat Plan Int Law. 2015; 202–18.
- 5. Alam MA. Marine spatial planning: Bangladesh perspective. Asia Pacific J Energy Environ. 2018;5(2):67–74.
- 6. Hunter D. The blue economy. Sea Technol. 2015;56(1):41-2.
- 7. Bari A. Our oceans and the blue economy: Opportunities and challenges. Procedia Eng. 2017;194:5-11.
- 8. Agardy T, Davis J, Sherwood K, Vestergaard O. Taking steps toward marine and coastal ecosystem-based management: An introductory guide. 2017;
- 9. Link JS, Browman HI. Operationalizing and implementing ecosystembased management. ICES J Mar Sci. 2017;74(1):379–81.
- Bank W, Affairs UND of E and S. The potential of the blue economy: increasing long-term benefits of the sustainable use of marine resources for small island developing states and coastal least developed countries. World Bank; 2017.
- 11. Pomeroy R, Douvere F. The engagement of stakeholders in the marine spatial planning process. Mar policy. 2008;32(5):816–22.
- Hassan D. The Great Barrier Reef-Maritime Spatial Planning. Environ Policy Law. 2013;43(4/5):259.
- 13. Santos CF, Orbach M, Calado H, Andrade F. Challenges in implementing sustainable marine spatial planning: the new Portuguese legal framework case. Mar Policy. 2015;61:196–206.
- 14. Douvere F. The importance of marine spatial planning in advancing ecosystem-based sea use management. Mar policy. 2008;32(5):762–71.
- Gee K, Blazauskas N, Dahl K, Göke C, Hassler B, Kannen A, Leposa N, et al. Can tools contribute to integration in MSP? A comparative review of selected tools and approaches. Ocean Coast Manag. 2019;179:104834.
- 16. Janßen H, Varjopuro R, Luttmann A, Morf A, Nieminen H. Imbalances in interaction for transboundary marine spatial planning: Insights from the Baltic Sea Region. Ocean Coast Manag. 2018;161:201–10.
- 17. Saha K, Alam A. Planning for Blue Economy: Prospects of Maritime Spatial Planning in Bangladesh. AIUB J Sci Eng. 2018;17(2):59–66.
- Agardy T, Di Sciara GN, Christie P. Mind the gap: addressing the shortcomings of marine protected areas through large scale marine spatial planning. Mar Policy. 2011;35(2):226–32.
- Katsanevakis S, Stelzenmüller V, South A, Sørensen TK, Jones PJS, Kerr S et al. Ecosystem-based marine spatial management: review of concepts, policies, tools, and critical issues. Ocean Coast Manag. 2011;54(11):807–20.
- Davies IM, Watret R, Gubbins M. Spatial planning for sustainable marine renewable energy developments in Scotland. Ocean Coast Manag. 2014;99:72–81.
- Hassan D, Alam A. Marine spatial planing and the great barrier reef marine park act 1975: An evaluation. Ocean Coast Manag. 2019;167:188–96.
- 22. Bakker YW, de Koning J, van Tatenhove J. Resilience and social capital: The engagement of fisheries communities in marine spatial planning. Mar Policy. 2019;99:132–9.

- 23. Hossain MS, Chowdhury SR, Navera UK, Hossain MAR, Imam B, Sharifuzzaman SM. Opportunities and strategies for ocean and river resources management. Dhaka Backgr Pap Prep 7th Five Year Plan Plan Comm Minist Planning, Bangladesh. 2014;
- 24. General Economics Division. 7th Five year Plan: Accelerating Growth, Empowering Citizens. 2015. p. 726.
- Islam MM, Shamsuddoha MD. Coastal and marine conservation strategy for Bangladesh in the context of achieving blue growth and sustainable development goals (SDGs). Environ Sci Policy. 2018;87:45–54.
- Alam A. Bangladesh: Legal Regimes for Marine Spatial Planning. Environ Policy Law. 2019;49(4/5):240–5.
- 27. Sarker S, Bhuyan MAH, Rahman MM, Islam MA, Hossain MS, Basak SC, Islam MM. From science to action: Exploring the potentials of Blue Economy for enhancing economic sustainability in Bangladesh. Ocean Coast Manag. 2018;157:180–92.
- 28. Kidd S, Ellis G. From the land to sea and back again? Using terrestrial planning to understand the process of marine spatial planning. J Environ Policy Plan. 2012;14(1):49–66.
- 29. Ehler C, Douvere F. Visions for a Sea change: Report of the First International Workshop on Marine Spatial Planning, Intergovernmental Oceanographic Commission and the Man and the Biosphere Programme UNESCO Headquarters. Paris, France. 8-10 November 2006. 2007;
- Ehler C, Douvere F. Marine spatial planning, a step-by-step approach towards ecosystem-based management. 2009;
- Ehler C. Conclusions: benefits, lessons learned, and future challenges of marine spatial planning. Mar Policy. 2008;32(5): 840-3.
- 32. Mannan MS. Stakeholder engagement in marine spatial planning of Bangladesh. 2019;
- 33. Douvere F, Ehler CN. New perspectives on sea use management: initial findings from European experience with marine spatial planning. J Environ Manage. 2009;90(1):77–88.
- 34. Ramieri E, Andreoli E, Fanelli A, Artico G, Bertaggia R. Methodological handbook on Maritime Spatial Planning in the Adriatic Sea. Final Rep Shape Proj WP4 "Shipping Towar Marit Spat Planning", Issu Date 10th. 2014;
- 35. Mohit M, Al A, Yamashiro M, Hashimoto N, Mia M, Ide Y, Kodama M. Impact assessment of a major river basin in Bangladesh on storm surge simulation. J Mar Sci Eng. 2018;6(3): 99.
- Master Mariner MBA. A Research Proposal on Implementing Marine Spatial Planning (MSP) in Bangladesh.
- 37. Rahman MR. Blue economy and maritime cooperation in the Bay of Bengal: Role of Bangladesh. Procedia Eng. 2017;194:356-61.
- Chowdhury SR. Maritime province of Bangladesh (map). Univ Chittagong. 2014;
- 39. Beck MW, Ferdaña Z, Kachmar J, Morrison KK, Taylor P. Best practices for marine spatial planning. Nat Conserv. 2009;25.
- Becker-Weinberg V. Portugal's legal regime on marine spatial planning and management of the national maritime space. Mar Policy. 2015;61:46–53.
- 41. Mannan CS, AFNI MBA. Advisory Report for MSP Effort in Bangladesh.
- Dalton TM. Beyond biogeography: a framework for involving the public in planning of US marine protected areas. Conserv Biol. 2005;19(5):1392-401.
- 43. Gleason M, McCreary S, Miller-Henson M, Ugoretz J, Fox E, Merrifield M, McClintock W, Serpa P, Hoffman K. Science-based and stakeholder-driven marine protected area network planning: a successful case study from north central California. Ocean Coast Manag. 2010;53(2):52–68.

- 44. Nutters HM, da Silva PP. Fishery stakeholder engagement and marine spatial planning: Lessons from the Rhode Island Ocean SAMP and the Massachusetts Ocean Management Plan. Ocean Coast Manag. 2012;67:9–18.
- 45. Oates J, Dodds LA. An approach for effective stakeholder engagement as an essential component of the ecosystem approach. ICES J Mar Sci. 2017;74(1):391–7.
- 46. Sarker S, Rahman MM, Yadav AK, Islam MM. Zoning of marine protected areas for biodiversity conservation in Bangladesh through socio-spatial data. Ocean Coast Manag. 2019;173:114–22.
- 47. Hussain MG, Failler P, Sarker S. Future importance of maritime activities in Bangladesh. J Ocean Coast Econ. 2019;6(2):3.
- 48. Crowder L, Norse E. Essential ecological insights for marine ecosystem-based management and marine spatial planning. Mar policy. 2008;32(5):772-8.

- 49. Rees SE, Rodwell LD, Attrill MJ, Austen MC, Mangi SC. The value of marine biodiversity to the leisure and recreation industry and its application to marine spatial planning. Mar Policy. 2010;34(5):868–75.
- 50. Bean TP, Greenwood N, Beckett R, Biermann L, Bignell JP, Brant JL, Copp GH, Devlin MJ, Dye S, Feist SW. A review of the tools used for marine monitoring in the UK: combining historic and contemporary methods with modeling and socioeconomics to fulfill legislative needs and scientific ambitions. Front Mar Sci. 2017;4:263.
- 51. Alam M. Marine spatial planning for Bangladesh: learning from the Great Barrier Reef Marine Park, Australia. 2020;