Original Paper

A STUDY ON ASSEMBLAGE OF INVERTEBRATES INHABITING ROCKY SHORES WITHIN THE PORT- LIMIT OF PORT- LOUIS, MAURITIUS

Julia Charles¹⁾, Chandani Appadoo²⁾, Asha Poonyth²⁾

¹⁾ Department of Biosciences, Faculty of Science, University of Mauritius, Reduit, Mauritius, Chapel Lane, L'Escalier, Mauritius

²⁾ Department of Biosciences, Faculty of Science, University of Mauritius, Reduit, Mauritius ³⁾ Mauritius Oceanography Institute, France Centre, Quatre Bornes, Mauritius

Received : January, 3, 2011 ; Accepted : January, 31, 2011

ABSTRACT

Rocky shores provide an important habitat for marine organisms. This study aimed at providing baseline data on assemblage of organisms on rocky shores within the port-limit of Port-Louis, Mauritius. Four rocky shores, with three at Pointe aux Sables (La Pointe1, La Pointe2, and Petit Verger) and one at Baie du Tombeau were studied from October 2007 to February 2008. On each site three stations, located at intervals of 2m, with an area of $40m^2$ each were set up. Intertidal organisms were hand-collected within forty-eight, $1m^2$ quadrat for invertebrates. Observations of 16,061 specimens led to identification of 30 faunal species belonging mostly to phyla Mollusca and Arthropoda. Mean total abundance of invertebrates per $1m^2$ varied from 729.22±173.07 at la Pointe2 to 143.97±11.43 at Baie du Tombeau. The gastropod, Planaxis sulcatus was the most abundant species at La Pointe1 and Petit Verger with mean abundance of 196.86±179.71 and 168.10±113.44 per $1m^2$ respectively. The bivalve, Modiolus auriculatus was the dominant species with mean abundance of 673.33±762.04 per $1m^2$ at La Pointe2 and Nerita punctata was most abundant (39.41±57.35 per $1m^2$) at Baie du Tombeau. Lowest Shannon diversity was observed La Pointe 2. The study is useful for future work on port area.

Keywords: Sheltered rocky shore ; fauna ; molluscs ; port area

Correspondence : <u>charlesjul@gmail.com</u>; <u>chandani@uom.ac.mu</u>; <u>apoonyth@mauritian-wildlife.org</u>

INTRODUCTION

Intertidal rocky coastlines are heterogeneous habitat that support a wide variety of living forms (Araújo, *et al.*, 2005). They encompass a gradient of environmental conditions from fully marine below low tidal levels to fully terrestrial where splash and spray reach to the highest levels above high tide (Underwood, 2000).

In Mauritius very few studies exist on rocky shore organisms. According to literature one of the studies was conducted by Hodgkin and Michel (1960) where zonation of plants and animals on rocky shores were looked into around the island. The aim of the present study was to assess the invertebrate assemblage in the port area. Moreover, the port area is an area that is vulnerable to invasion by introduced species which are recognised as a serious threat to the natural ecology of biological systems worldwide (Mack, *et al.*, 2000). One of the first studies that need to be carried out is a port baseline survey and this study aims at contributing to biological aspect of the port area.

Invasive species are organisms that take hold of foreign habitats and become aggressive (Mooney and Hobbs, 2000). By extending its range into new regions invasive species have negative impacts on the native biota or local economies (Mooney, *et al.*, 2005). Invasive alien species are a major threat to biodiversity (Mack, *et al.*, 2000) especially in oceanic islands where high rates of endemism prevail as cited by Florens, *et al.*, (2010) and Baider and Florens (2011). Some of the introduced species are capable of causing serious harm to native biodiversity by preying on indigenous species or by aggressively competing for space (Thompson, *et al.*, 2002). Mooney, *et al.*, (2005) report that invasive species may act as fish disrupters, impede navigation, be animal disease promoters, act as loggers to water works and act as modifiers of evolution.

The introduction of non-native species in coastal environment may occur either intentionally through deliberate importation of species for aquaculture or unintentionally through transport of fouling communities on sea chests and hulls' vessels, and that of planktonic larvae in ballast water (Carlton, 1987. Carlton and Geller, 1993. Grosholzl, 2002). The latter is thought to be the principal vector for the introduction of invasive species and is likely to remain with growing international trade.

The causes of invasion by introduced species is dependent on various ecological factors such as species diversity, richness and resource availability (Crawley, 1987).

Before assessing the susceptibility of an environment to invasion one of the first studies that need to be carried out is a baseline survey of the actual assemblages of organisms.

MATERIALS AND METHODS

Characteristics of study site

Four rocky shores on the western coast were chosen within the port-limit of Port-Louis Mauritius to be representative of the Port area (**Fig. 1**). One shore was at Baie du Tombeau $(20^{\circ} 7' 10" \text{ S}, 57^{\circ} 29' 29" \text{ E})$ and three at Pointe aux Sables namely La Pointe1, La Pointe2 $(20^{\circ}10'25"\text{S} 57^{\circ}26'16"\text{E})$ and Petit Verger $(20^{\circ}13'2" \text{ S}, 57^{\circ} 30' 41" \text{ E})$. These shores were characterized by basalt boulder rocks of varying dimensions. The shore topography of Pointe aux Sables was predominantly big boulders rocks closely packed together whereas that of Baie du Tombeau drops from a steep cliff to rocky platforms with boulder rocks sparsely distributed along the shore.

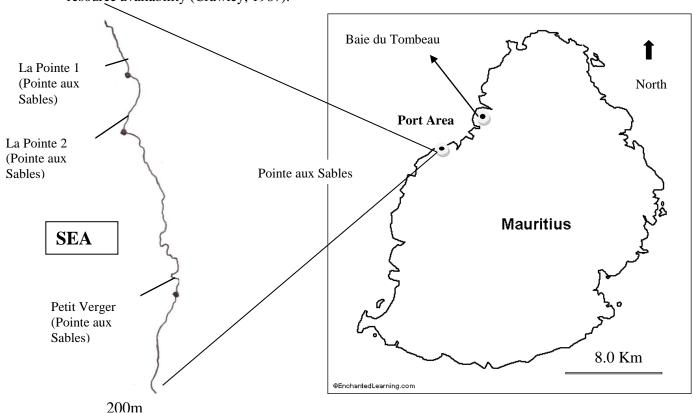


Fig.1. Map of Mauritius showing locations of four sampling sites (three at Pointe aux Sables (La Pointe 1, La Pointe2 and Petit Verger) and one at Baie du Tombeau. Sites are located within the Port limit of Port-Louis.

Sampling method

Sampling was conducted during daytime at low tide from October 2007 to February 2008. At each study site at Pointe aux Sables and Baie du Tombeau, three stations of $40m^2$ (10 m parallel x 4 m perpendicular to shore) were defined. The stations were at intervals of 2m from each other alongside the coastline. Using stratified random sampling, the station was then subdivided symmetrically into two equal areas (first 2 m perpendicular to shore line demarking the upper area of the station and the next 2 m demarking the lower area of the station). Within each area two 1m² quadrat, subdivided into 16 subquadrats of 625cm², were placed haphazardly and all organisms occurring in each 1m² quadrat (except for those trapped in sediments), were hand collected by scraping the rock surface with a hand shovel. A total of 48 quadrats of 1m² were sampled within the 12 stations visited over the period of the study. Counting and identification of organisms (except sessile organisms) were done in the laboratory. All organisms were identified at least to the family level and in where possible to species level, using field guides such as Driva and Maurice (2001), Richmond (1997) and Michel (1985).

Data analysis

Total abundance of organisms was computed as number per $1m^2$ quadrats. Species diversity and evenness was calculated using the Shannon-Weiner diversity index and the Evenness index (Magurran, 1988). Similarity was calculated using the Jaccard Similarity index (Henderson, 2003) and proportional abundance of the most abundant species was calculated using the Berger-Parker index (Magurran, 1988).

RESULTS AND DISCUSSION

Results

Fauna and algae of rocky shores

A total of 16,061 specimens were collected from the 48 quadrats sampled at the four sites. Highest number of organisms was collected on sites at La Pointe2, 8751 (729.22 \pm 173.07 per 1m²) organisms and the lowest number at Baie du Tombeau, 1728 organisms (143.97 \pm 11.43 per 1m²) collected from the 12 quadrats set up at each site (**Fig. 2.**).

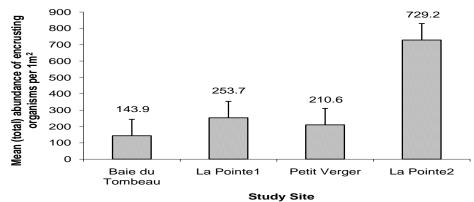


Fig. 2. Mean (total) abundance of encrusting organisms per $1m^2$ at each study site. Columns and bars denote average and standard deviation of data collected at the four rocky shores

Planaxis sulcatus was the most abundant species per $1m^2$ on sites at La Pointe1 and Petit Verger with mean abundance of 196.86 ± 179.71 (Percentage abundance 77% per $1m^2$) and 168.10 ± 113.44 (Percentage abundance 79% per $1m^2$) respectively (**Fig. 3**) but it was less abundant on sites at Baie du Tombeau with mean abundance of 23.66 ± 41.99 per $1m^2$

(Percentage abundance 16 % per $1m^2$) (**Fig. 3**). The bivalve *Modiolus auriculatus* was the most abundant species on sites at La Pointe2 with mean abundance of 673.33 ± 762.04 per $1m^2$ (percentage abundance 92% per $1m^2$)(**Fig. 3**) and the second most abundant species on sites at Baie du Tombeau (**Fig. 3**) with mean abundance of 38.08 ± 49.83 per $1m^2$ (Percentage

abundance 26% per 1m²). However, it was not recorded from sites at Petit Verger (**Table 1**). **Table 1.** List of families of invertebrates identified on the four rocky shores with their respective mean and standard deviation per 1m². -- denote absence of this family on site and the number of * indicates the number of species recorded in each of these families

Mollusca Class Gastropoda Family	Number of species per Family	Baie du Tombeau	La Pointe1	Petit verger	La Pointe2	
Buccinidae	1	1.08 ± 1.50	2.08±6.30	0.08±0.28	7.91±16.61	
Cerithiidae	1		033±1.15	0.16±0.57		
Conidae	1		0.08 ± 0.28			
Coralliophilidae	1	0.08 ± 0.28				
Cypraeidae	1	0.08 ± 0.28				
Littorinidae	3			3.66±97.2***		
Mitridae	1	0.75±2.0			0.08 ± 0.28	
Municidae	1	0.58±11.44	1.75±3.19	0.66±1.23	1.91±3.20	
Nassariidae	1	0.33±1.15	0.25±0.86		1.75±4.11	
Neritidae	3	53.0±53.99*** (Including <i>Nerita punctata</i> (Quoy and Gaimard, 1834))	13.0±17.19** (Including Nerita punctata)	27.25±34.76 (Nerita punctata)		
Patellidae	2	4.25±4.36**	0.83 ± 5.73	1.08 ± 2.93	3.41±6.92	
Planaxidae	1	23.66±41.99 (<i>Planaxis</i> sulcatus (Born, 1791))	196.86±179.7 (Planaxis sulcatus)	168.0±113.44 (Planaxis sulcatus)		
Mollusca Class Bivalvia Family						
Isognomotidae	1	1.41 ± 2.60	8.53±27.5	8.91±29.32	0.25 ± 0.62	
	2	55.58±50.16** (including Modiolus auriculatus	28.33±107.9** (including Modiolus auriculatus)	0.08±0.28 (excluding <i>Modiolus</i> auriculatus)	709.66±796.5* (including Modiolus auriculatus)	
Mytilidae	2	(Krauss, 1848)) 13.25±27.34	0.08±0.28	,	,	
Neridae		15.25±27.54	0.08±0.28			
<u>Total</u> Arthropoda Class Malacostraca Family	22					
Diogenidae	4	0.66±1.34****	0.50±1.73	0.16±0.57	1.58±0.98***	
Grapsidae	2	0.33±1.15		0.41±1.15**	0.08 ± 0.28	
Portunidae	1	0.08 ± 0.28				
Total	7					
Echinodermata Class Echinoidea Family						
Parasaleniidae	1	0.08 ± 0.28				
<u>Total</u>	1					
Total No of Species identified in all	30					

Except for La Pointe2, the gastropod *Nerita punctata* was present on all sites with a mean abundance of 39.41 ± 57.35 at Baie du Tombeau (percentage abundance of 27% per 1m²) (**Fig. 3**) to 7.91 ± 16.49 at La Pointe1, (Percentage abundance 3% per 1m²) (**Fig. 3**). Calculated mean abundance for the other

families of molluscs (**Table 1**) on the four study sites varied from 13.25 ± 27.34 to 0.08 ± 0.28 per $1m^2$. The family Diogenidae was the most abundant arthropods on all sites. Their mean abundance varied from 0.66 ± 1.55 to 0.08 ± 0.28 . The most abundant species are illustrated in **Fig. 4.**

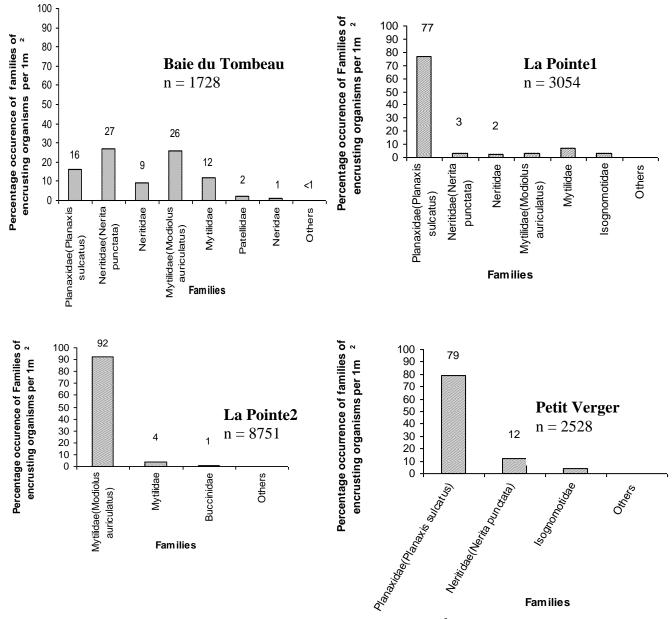


Fig. 3. Percentage occurrence of families of encrusting organisms per $1m^2$ for the four study sites. n is the number




Fig. 4. Most abundant species collected on sites. *Planaxis sulcatus* at La Pointe1 and Petit Verger, *Nerita punctata* at Baie du Tombeau and *Modiolus auriculatus* at La Pointe2. Scale is in cm.

Species diversity and similarity

Highest species diversity and evenness (Shannon-Wiener diversity index 1.88, Shannon Evennness index, 0.23) (**Table 2**) was calculated for sites at Baie du Tombeau. Berger-parker dominance index calculated as a measure of diversity indicates a low diversity on shores at La Pointe2.

Variation in similarities among shores range from lowest number of shared species (Jaccard Similarity index, 0.27) between sites at La Pointe2 and Petit Verger to highest number of shared species (Jaccard Similarity index, 0.47) (**Table 3**) between sites at La Pointe1 and Petit Verger. Calculation of mean similarity was also conducted for the three stations belonging to the four study sites so as to identify the similarity level among the three stations within each site i.e. assessing the probability of sampling the same species in the three stations. The results revealed that La Pointe2 has the highest similarity between its three stations (Mean Jaccard Similarity index, 0.49) and Baie du Tombeau the least (Mean Jaccard Similarity, 0.23).

Table 2. Relationship between species diversity, evenness and dominance for the four study sites.

Sites	No of organisms	No of Families	Shannon Diversity index	Shannon Evenness index	Berger Parker index
Baie du Tombeau	1728	16	1.88	0.23	0.27
La Pointe1	3054	12	1.01	0.12	0.77
Petit Verger	2528	11	0.78	0.10	0.79
La Pointe2	8751	9	0.37	0.04	0.92

	La Pointe1 v/s La Pointe 2	La Pointe1 v/s Petit Verger	La Pointe2 v/s Petit Verger	La Pointe1 v/s Baie du Tombeau	Baie du Tombeau v/s Petit Verger	Baie du Tombeau v/s La Pointe2
Proportional Number of Families common to both sites over total Number of Families in both sites	7/14	9/12	7/11	10/16	9/16	9/16
Jaccard similarity	0.32	0.47	0.27	0.42	0.28	0.41

Table 3. List of shared families between the different shores with their respective Jaccard similarity index.

DISCUSSION

Rocky shore fauna

The invertebrate faunal assemblage was dominated by gastropods (Phylum Mollusca). Similar observations have been made by Hodgkin and Michel (1960) in their study of 'Zonation of plants and animals on rocky shores of Mauritius'. Moreover the genera *Planaxis* and *Nerita* species are characteristics of sheltered rocky shores as is the case of the fours shores under the present study.

The presence of high numbers of the bivalve Modiolus auriculatus is also noted in the present study. Seed and Suchanek (1992) stated that Modiolus auriculatus are dominant space occupiers on rocky shores resistant to high temperature which span the entire vertical area from low zone to high zone; likewise this was reflected on shores at La Pointe2 with a high dominance of Modiolus auriculatus. Planaxis tend to be among the most abundant gastropod on shores at Baie du Tombeau, La Pointe1 and Petit Verger. This observation is in line with observations made by Hodgkin and Michel (1960) who characterised Planaxis as the commonest mollusc's grazers on sheltered shores. Baissac, et al., (1962), who studied rocky shores of Mauritius, pointed out that rocky shore at Pointe aux Sables is characterised mostly by families of Littorinidae, Planaxidae, Mytilidae, Cerithiidae and Grapsidae. Similarly these organisms were observed on shores at Pointe aux Sables.

Faunal Diversity

The greatest species diversity and evenness was obtained for shores at Baie du Tombeau,

consequently the lowest dominance index was obtained for this study site. Laboratory experiments conducted by Kassen (2002), demonstrated a positive correlation between habitat heterogeneity and species diversity.

Likewise the high diversity at Baie du Tombeau can be attributed to the fact that Baie du Tombeau has a higher habitat complexity as compared to the other shores. The large number of crevices (compared to shores at Pointe aux Sables), observed during sampling on sites at Baie du Tombeau harboured a greater variety of organisms.

Similarity between shores

Based on Jaccard similarity index the highest similarity was found between sites at La Pointel and Petit Verger. Possibly there is no monopolisation of abiotic resources by a dominant species as is the case of the dominant space occupiers Modiolus auriculatus at La Pointe2. One of the factors affecting susceptibility of a community to invasion by opportunistic organisms is diversity of organisms on the shore. Works by Elton (1958) and Lavorel, et al., (1999) showed that resistance to invasion may be enhanced in species rich communities or in communities with diverse functional groups. According to these more diverse, complex and constant habitats are less susceptible to invasion as compared to less diverse habitats; this is because diversity reduces the survival and percent cover of invaders and may decrease their settlement and recruitment indirectly mostly because in such communities the amount of space available is a limiting factor (Stachowicz, et al., 2002). In the present study Baie du Tombeau bears the highest diversity of organisms compared to the other rocky shores and may be considered to be less susceptible to invasion compared to the other rocky shores.

CONCLUSION

The study provides information on the sheltered rocky shore fauna in the port area (namely Pointe aux Sables on the south and Baie to du Tombeau on the north), together with knowledge on species composition and abundance. It will be useful for further studies on port area especially with regards to risk to invasion by other species.

ACKNOWLEDGEMENT

The authors are grateful to University of Mauritius for transport and logistics. We are also grateful to Mauritius Oceanography Institute, for appreciating our work in an oral presentation during the National Ocean Forum, 2009. We are grateful to Dr Florens for assistance with literature.

References

- Araújo R., I. Bárbara I. Sousa-Pinto and V. Quintino. 2005. Spatial variability of intertidal rocky shore assemblages in the northwest coast of Portugal. *Estur. Coast. and Shelf Sci.* 64 (4): 658 – 670
- Baissac, J.B., P.E. Lubet and C. Michel. 1962. Les biocenoses benthiques littorales de l'île Maurice. *Rec. Trav. Stat. Mar. d'Endoumne* 25: 253-291.
- Baider, C. and F.B. Florens. 2011. Control of invasive alien weeds averts imminent plant extinction. *Biol. Invasions*. DOI 10.1007/s10530-011-9980-3.
- Carlton, J. T. 1987. Patterns of transoceanic marine biological invasions in the Pacific *Ocean. Bull. Mar. Sci.* 41: 452–465.
- Carlton, J. T. and J. B. Geller. 1993. Ecological roulette: the global transport of nonindigenous marine organisms. *Science* 261: 78–82.

- Crawley, M. J. 1987. What makes a community invasible? *in* A. J. Gray, M. J. Crawley, and P. J. Edwards, editors. Colonization, succession and stability. Blackwell, Oxford, UK: 429–453.
- Driva, J. and J. Maurice. 2001. Coquillages de la Réunion et de L'Ile Maurice, Les Editions du Pacifiques, Times Media Private Limited.
- Elton, C.S. 1958. The Ecology of Invasions by Animals and Plants. Methuen: London, UK.
- Florens, F.B., J. Mauremootoo, S.M Fowler, L. Winter and C. Baider. 2010. Recovery of indigineous butterfly community following control of invasive alien plants in a tropical island's wet forest. *Biodivers. Conserv.* 19: 3835-3848.
- Grosholz, E. 2002. Ecological and evolutionary consequences of coastal invasions. *Trends Ecol. Evol.* 17: 22-27.
- Henderson P.A. 2003. Practical Methods in Ecology [e-book], Blackwell Science Ltd: United Kingdom.
- Hodgkin, E.P and C. Michel. 1960. Zonation of plants and animals on rocky shores of Mauritius. *Proc. Roy. Soc. Arts Sci. Maur.* 2 (2): 121-144.
- Kassen. R. 2002. The experimental evolution of specialists, generalists, and the maintenance of diversity *J. Evol. Biol.* 15(2): 173–190.
- Lavorel S., A.H. Priur-Richard and K. Grigulis. 1999. Invasibility and diversity of plant communities from patterns to processes. *Div. and Distrib.* 5: 41-49.
- Mack, R., D. Simberloff, W. Lonsdale, H. Evans, M. Clout, F. Bazzaz. 2000. Biotic invasions: causes, epidemiology, global consequences and control *Ecol. Applic.* 10: 689-710.
- Magurran, A. 1988. Ecological diversity and its measurement. New Jersey: Princeton University Press.

- Michel, C. 1985. Marine Molluscs of Mauritius, Editions de L'Ocean Indien.
- Mooney, H.A. and R.J. Hobbs. 2000. Invasive species in a changing world. Island Press. Washington, DC.
- Mooney. H.A., R.N. Mack, J.A. McNeely, L.E. Neville, P. Schei and J.K. Waage. 2005. Invasive alien species: a new synthesis, Island Press, Washington, DC.
- Richmond, M.D. 1997. A guide to the seashores of Eastern Africa and the Western Indian Ocean, SIDA, Department for Research Cooperation, SAREC.
- Seed, R. and T.H. Suchanek. 1992. Population and community ecology of Mytilus. In "The Mussel Mytilus: Ecology, Physiology, Genetics, and Culture", Ed

by Gosling, E.M., editor, Elsevier Science Publishers: Amsterdam, pp. 87– 169.

- Stachowicz, J.J., H. Fried, R.W. Osman. and R.B. Whitlatch. 2002. Biodiversity, Invasion resistance, and Marine ecosystem function: *Reconc. Pat. Process. Ecol.* 83(9): 2575-2590
- Thompson, R.C., T.P. Crowe, and S.J. Hawkins. 2002. Rocky intertidal communities: past environmental changes, present status and predictions for the next 25 years. *Environmental Conservation*. 29, 168-91
- Underwood A.J. 2000. Experimental ecology of rocky intertidal habitats: what are we learning? *J. Exp. Mar. Biol. Ecol.* 250(1 2): 51 76.